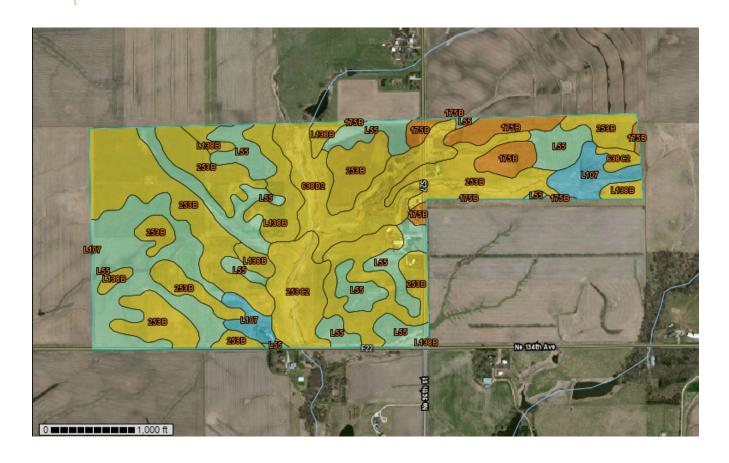


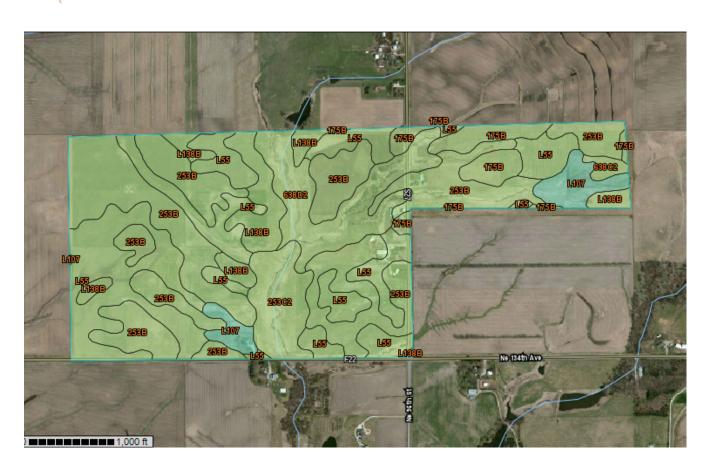
Carney Family Farms - Soil Map Drainage Class



Tables — Dra	inage Class — Summary By Map Unit			6		
Summary by Map Unit — Polk County, Iowa (IA153)						
Map unit symbol	Map unit name	Rating	Acres in AOI	Percent of AOI		
175B	Dickinson fine sandy loam, 2 to 5 percent slopes	Somewhat excessively drained	15.6	5.2%		
253B	Farrar fine sandy loam, 2 to 5 percent slopes	Well drained	115.8	38.3%		
253C2	Farrar fine sandy loam, 5 to 9 percent slopes, moderately eroded	Well drained	17.8	5.9%		
638C2	Clarion-Storden complex, 5 to 9 percent slopes, moderately eroded	Well drained	2.3	0.7%		
638D2	Clarion-Storden complex, 9 to 14 percent slopes, moderately eroded	Well drained	30.3	10.0%		
L55	Nicollet loam, 1 to 3 percent slopes	Somewhat poorly drained	85.5	28.3%		
L107	Webster clay loam, Bemis moraine, 0 to 2 percent slopes	Poorly drained	13.1	4.3%		
L138B	Clarion loam, Bemis moraine, 2 to 6 percent slopes	Well drained	22.0	7.3%		
Totals for Area of Interest			302.2	100.0%		



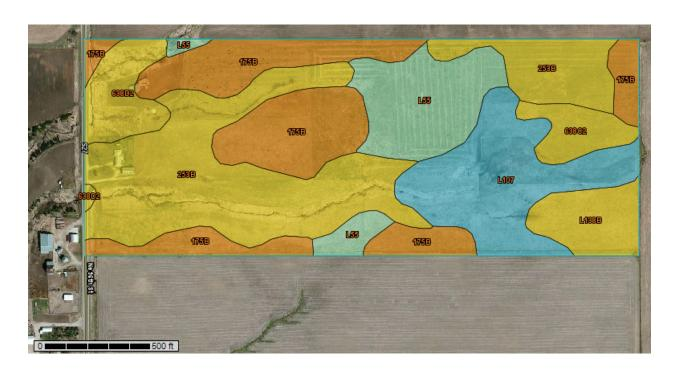
Carney Family Farms - Soil Map "ph rating"



Tables — pH (1 to 1 Water) — Summary By Map Unit						
Summary by Map Unit — Polk County, Iowa (IA153)						
Map unit symbol	Map unit name	Rating	Acres in AOI	Percent of AOI		
175B	Dickinson fine sandy loam, 2 to 5 percent slopes	6.3	15.6	5.2%		
253B	Farrar fine sandy loam, 2 to 5 percent slopes	6.5	115.8	38.3%		
253C2	Farrar fine sandy loam, 5 to 9 percent slopes, moderately eroded	6.4	17.8	5.9%		
638C2	Clarion-Storden complex, 5 to 9 percent slopes, moderately eroded	6.5	2.3	0.7%		
638D2	Clarion-Storden complex, 9 to 14 percent slopes, moderately eroded	6.5	30.3	10.0%		
L55	Nicollet loam, 1 to 3 percent slopes	6.2	85.5	28.3%		
L107	Webster clay loam, Bemis moraine, 0 to 2 percent slopes	6.6	13.1	4.3%		
L138B	Clarion loam, Bemis moraine, 2 to 6 percent slopes	6.2	22.0	7.3%		
Totals for Area of Interest			302.2	100.0%		



Carney Family Farms - Soil Map (East Parcel)



Summary by Map Unit — Polk County, Iowa (IA153)						
Map unit symbol	Map unit name	Rating	Acres in AOI			
175B	Dickinson fine sandy loam, 2 to 5 percent slopes	Somewhat excessively drained	15.2			
253B	Farrar fine sandy loam, 2 to 5 percent slopes	Well drained	20.5			
638C2	Clarion-Storden complex, 5 to 9 percent slopes, moderately eroded	Well drained	2.3			
638D2	Clarion-Storden complex, 9 to 14 percent slopes, moderately eroded	Well drained	3.4			
L55	Nicollet loam, 1 to 3 percent slopes	Somewhat poorly drained	7.9			
L107	Webster clay loam, Bemis moraine, 0 to 2 percent slopes	Poorly drained	9.7			
L138B	Clarion loam, Bemis moraine, 2 to 6 percent slopes	Well drained	3.4			
Totals for Area of Interest						



Carney Family Farms - Soil Map Drainage Class with Topographic Map (East Parcel)



NOTE: 10 feet of elevation change occurs between each line. Thicker line in the center of the map is 950 feet of elevation. Upper right corner of parcel is at approximately 995 feet above sea level. The lowest elevation of the parcel is approximately 910 feet above sea level at the road on the west side in the center of the parcel.

Topographic map accessed at the Iowa Geographic Map Server - Iowa State University Geographic Information Systems Support and Research Facility www.ortho.gis.iastate.edu/

Soil map accessed at the USDA online Web Soil Survey websoilsurvey.sc.egov.usda.gov